

Geophex Ltd

GEM-2

The GEM-2 is a handheld, digital, programmable, broadband electromagnetic sensor. Combining cutting-edge technology with simplicity of use, the GEM-2 is the finest electromagnetic geophysical sensor for geological, environmental, and geotechnical surveys. The GEM-2 package consists of the sensor boom (ski), that contains all the sensing elements an electronics console with a removable battery that's plugs into the ski, a detachable PDA as the user interface and display, and a shoulder strap.



GEM-2 - Technical Specifications

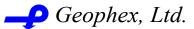
Programmable Operation Bandwidth: 300 Hz to 96 kHz Frequency Domain: Single frequency or Multiple frequencies Sampling rate Selectable: 30 Hz or 25Hz Ski: Fiberglass foam 2 kg, L 183cm, W 12.5cm Coil configuration: coplanar Maximum TX moment: 3 Amp m2 at 330 Hz Rechargeable battery: 12VDC Output: Inphase and Quadrature in ppm at each frequency Apparent conductivity and Magnetic susceptibility Powerline amplitude

Realtime GPS input for navigation Remote operation options User Interface and data Logger: Socket PDA Communication: Bluetooth with the PDA and Computer or RS232



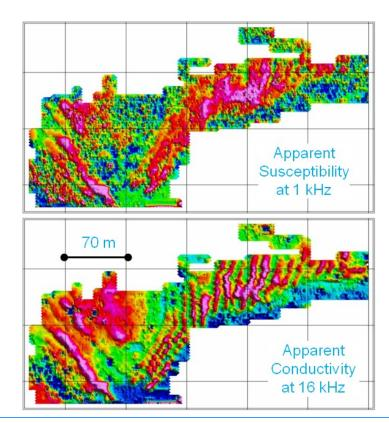
The GEM -2 is suitable for investigations in

Shallow geology Groundwater Geotechnical Engineering Soil Science Archaeology Environmental Contaminations Underground facilities Continuous EMI Spectrum

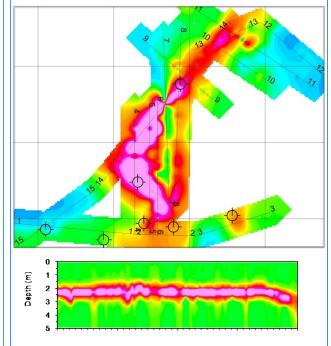


605 Mercury Street, Raleigh, North Carolina 27603 USAPhone(919) 839-8515Websitewww.geophex.comemailsales@geophex.com

Forgotten Landfill: While historical photographs showed burial activities at this site, there were no records showing the areal extent of the buried waste. GEM-2 was used to map all burial trenches and to prioritize locations for remediation.

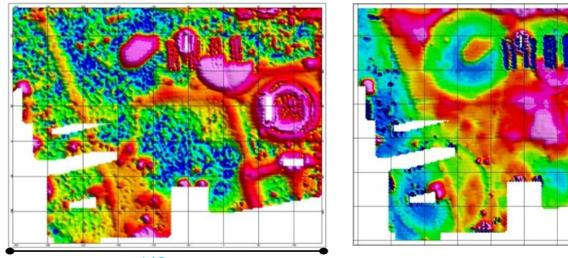


Brine Contamination at an Oil Field: The U. S. Geological Survey (USGS) conducted a GEM-2 survey to characterize shallow brine contamination at an oil field in Oklahoma. Data were collected at five frequencies from 330 Hz to 47,010 Hz. The figures below show the apparent conductivity map at 14 kHz, which define the brine concentration in 3D.



A conductivity-depth section defines the brine concentration at depths of 2–3 m, which was later confirmed by drilling.

10 m



140 m

Apparent Susceptibility at 1 kHz

Apparent Conductivity at 7 kHz

Environmental Site Characterization: A GEM-2 survey was performed for the site characterization of a former industrial plant in Binghamton, NY. The objective was to identify and delineate subsurface features associated with past site operation. The data, shown above, located buried foundations, utility pipes, fill areas, concrete pads, contaminants, and other buried objects associated with the former plant.